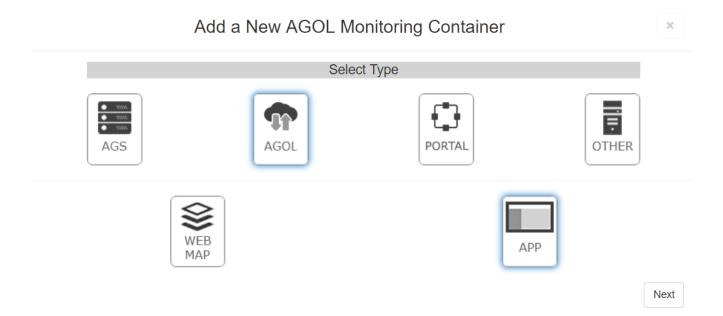
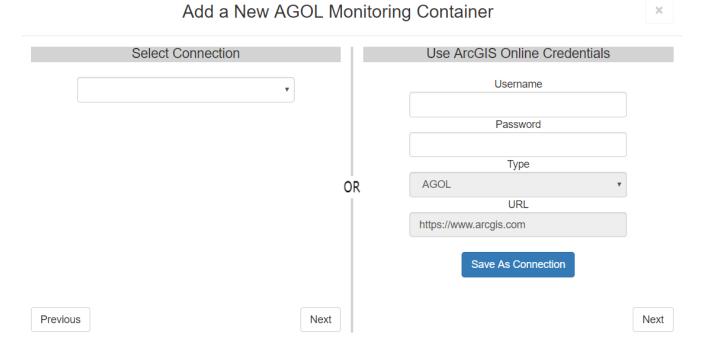
Adding AGOL Application Monitoring Containers



Once you have chosen to add an ArcGIS Online application container, you will be presented with the following dialog.



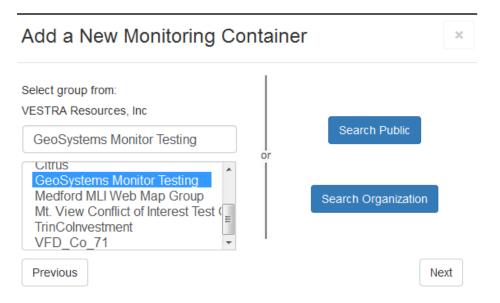
An ArcGIS Online container can be added in 2 different ways.

1. You can use the left side dropdown to select a connection. See <u>Connections</u> for more information.

2. You can provide an ArcGIS Online username and password.

After you have either provided a connection, or ArcGIS Online credentials, clicking the corresponding [Next] button will continue to the next window.

The GeoSystems Monitor will take the information provided and generate a list of groups the



Select a group or search Public/Organization and click the [Next] button.

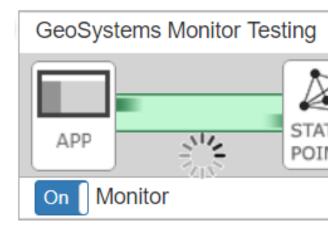
Add a New Monitoring Container				
Name	Туре			
GeoSystems Monitor	Application			
Iron Complex Progression_Update	Application			
Previous	Create Container			

This will bring up the next panel where all of the applications will be shown.

Once completed, click the [Create Container] button to create your monitoring container.

At this point a new container will appear on the dashboard, with a spinning icon indicating it's in the process of setting up the individual monitoring points.

When it's completed setting up the individual monitoring points, the spinning icon turns into a check mark, and the monitoring container can be opened (by clicking on Status Points) to reveal the points inside (see image below).



STATUS	POINTS FOR: GEOSYSTEMS MONITOR TESTIN	G APPLICATIONS				×	
	+ C 🗠 🕅 🏢	All 4 Up 4 Down 0 Slow 0 Warning 0 Inactive 0					
ID	Name	Description	Active	Status	Info	Last Check Time	
2	Iron Complex Progression_Update	Application	Yes	Up	N/A	8/13/2018 12:44:31 PM	
3	MCVFD_Company_71	Application	Yes	Up	N/A	8/13/2018 12:44:30 PM	
4	TCI Iron Complex Firelines	Application	Yes	Up	N/A	8/13/2018 12:44:30 PM	
5	TCI Iron Complex Progression	Application	Yes	Up	N/A	8/13/2018 12:44:30 PM	

This completes the process of creating a container of monitoring points for an app, which can now be moved (drag & drop) to a preferred location or moved to another tab.

Article ID: 238

Last updated: 13 Aug, 2018

Revision: 3

GeoSystems Monitor Enterprise -> Product Guide v4.0 -> Adding Monitoring Containers & Points -> Adding AGOL Container -> Adding AGOL Application Monitoring Containers

http://www.vestra-docs.com/index.php?View=entry&EntryID=238